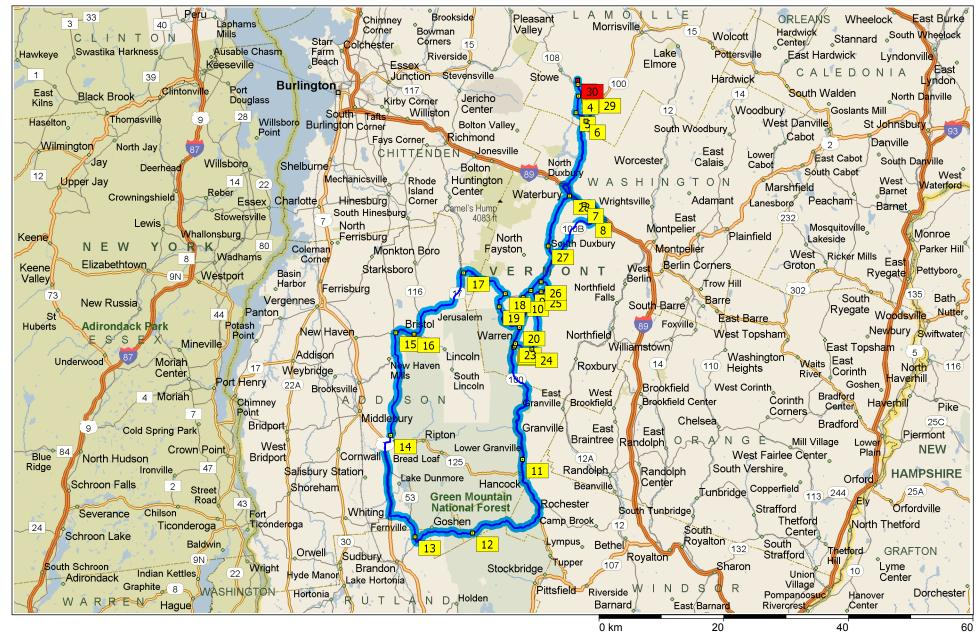
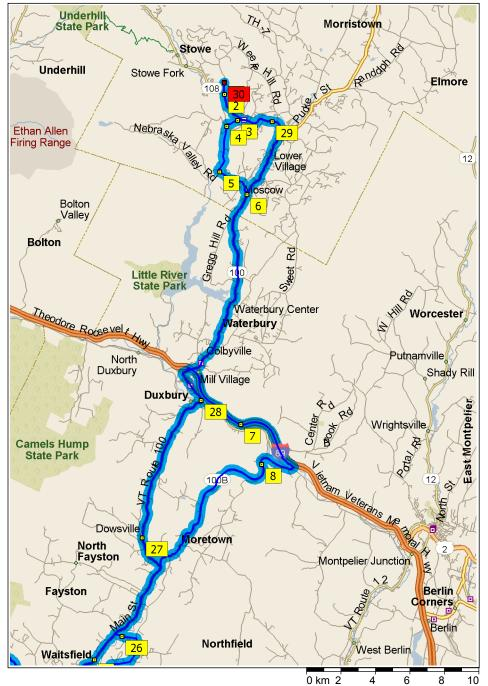
Sunday Tour 253.8 kilometers; 4 hours, 1 minute

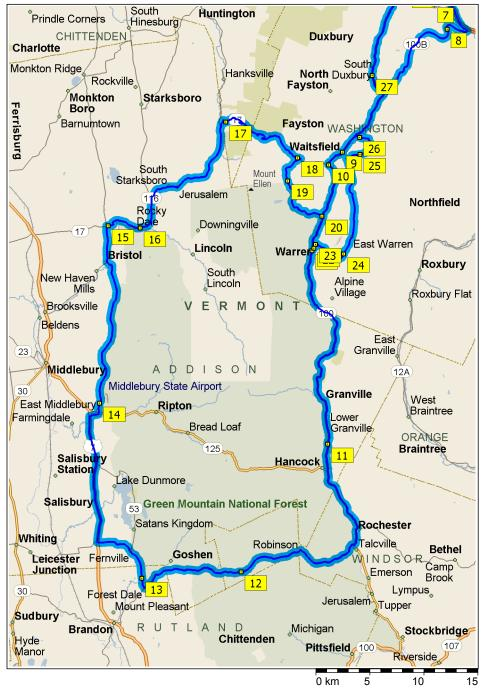


Copyright © and (P) 1988–2012 Microsoft Corporation and/or its suppliers. All rights reserved. http://www.microsoft.com/streets/ Certain mapping and direction data © 2012 NAVTEQ. All rights reserved. The Data for areas of Canada includes information taken with permission from Canadian authorities, including: © Her Majesty the Queen in Right of Canada, © Queen's Printer for Ontario. NAVTEQ and NAVTEQ on BOARD are trademarks of NAVTEQ. © 2012 Tele Atlas North America, Inc. All rights reserved. Tele Atlas and Tele Atlas North America are trademarks of Tele Atlas, Inc. © 2012 by Applied Geographic Solutions. All rights reserved. Portions © Copyright 2012 by Woodall Publications Corp. All rights reserved.



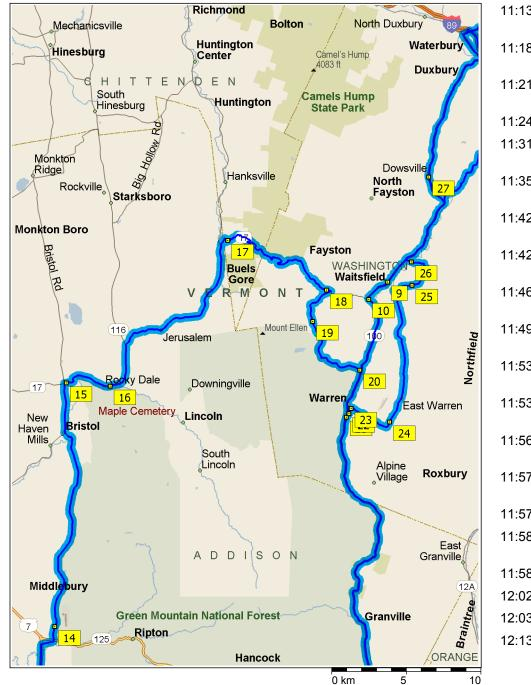
9:00 AM	0.0 km	 Depart StoweHof Inn on Edson Hill Rd (South) for 0.6 km
9:01 AM	0.6 km	Bear LEFT (South-East) onto VT-108 [Mountain Rd] for 0.1 km
9:01 AM	0.7 km	2 At Mountain Rd, stay on VT-108 [Mountain Rd] (South) for 1.9 km
9:03 AM	2.6 km	Turn RIGHT (West) onto Luce Hill Rd for 0.2 km
9:04 AM	2.9 km	3 At Luce Hill Rd, stay on Luce Hill Rd (West) for 0.7 km
9:05 AM	3.5 km	Turn LEFT (South) onto Barrows Rd for 0.1 km
9:05 AM	3.7 km	4 At Barrows Rd, stay on Barrows Rd (South) for 2.7 km
9:09 AM	6.4 km	Turn LEFT (South-East) onto Moscow Rd for 0.1 km
9:09 AM	6.5 km	5 At Moscow Rd, stay on Moscow Rd (East) for 2.2 km
9:12 AM	8.8 km	Turn RIGHT (South) onto VT-100 [Waterbury Rd] for 0.1 km
9:12 AM	8.9 km	6 At 2618 Waterbury Rd 100, stay on VT-100 [Waterbury Rd] (South) for 11.6 km
9:21 AM	20.4 km	Take Ramp (RIGHT) onto I-89 [Vietnam Veterans Memorial Hwy] for 5.0 km towards I-89 S
9:24 AM	25.4 km	7 At near Duxbury, stay on I-89 [Vietnam Veterans Memorial Hwy] (East) for 3.3 km
9:26 AM	28.7 km	At exit 9, turn RIGHT onto Ramp for 0.4 km towards VT-100B / US-2 / Middlesex / Moretown
9:26 AM	29.1 km	Turn RIGHT (South-West) onto Center Rd for 0.1 km towards US-2 / VT-100b
9:27 AM	29.2 km	Turn LEFT (South-East) onto US-2 [Theodore Roosevelt Hwy] for 0.9 km
9:28 AM	30.1 km	Turn RIGHT (South) onto VT-100B [Ryan Rd] for 0.2 km
9:29 AM	30.4 km	Keep STRAIGHT onto VT-100B [Route 100 B] for 2.2 km
9:31 AM	32.6 km	8 At VT-100B, stay on VT-100B [Route 100 B] (South) for 10.3 km

Copyright © and (P) 1988–2012 Microsoft Corporation and/or its suppliers. All rights reserved. http://www.microsoft.com/streets/ Certain mapping and direction data © 2012 NAVTEQ. All rights reserved. The Data for areas of Canada includes information taken with permission from Canadian authorities, including: © Her Majesty the Queen in Right of Canada, © Queen's Printer for Ontario. NAVTEQ and NAVTEQ ON BOARD are trademarks of NAVTEQ. © 2012 by Applied Geographic Solutions. All rights reserved. Portions © Copyright 2012 by Woodall Publications Corp. All rights reserved.



9:41 AM	42.9 km	Keep STRAIGHT onto VT-100 [VT Route 100] for 7.0 km
9:47 AM	49.9 km	 9 At Turn Left on Bridge Street, stay on VT-100 [Main St] (West) for 1.9 km
9:50 AM	51.7 km	10 At VT-100, stay on VT-100 [43rd Infantry Division Memorial Hwy] (South-East) for 29.6 km
10:12 AM	81.4 km	11 At near Lower Granville, stay on VT-100 [VT Route 100] (South) for 10.6 km
10:21 AM	91.9 km	Turn RIGHT (West) onto VT-73 [Brandon Mountain Rd] for 6.3 km
10:27 AM	98.3 km	Turn LEFT to stay on VT-73 [Brandon Mountain Rd] for 6.3 km
10:31 AM	104.5 km	12 At Brandon Mountain Rd, stay on VT-73 [Brandon Mountain Rd] (West) for 4.7 km
10:35 AM	109.3 km	Keep STRAIGHT onto VT-73 [Gap Rd] for 3.9 km
10:38 AM	113.2 km	Keep STRAIGHT onto VT-73 [Forest Dale Rd] for 1.6 km
10:39 AM	114.7 km	Turn RIGHT (North) onto VT-53 [North St] for 1.0 km
10:41 AM	115.7 km	13 At North St, stay on VT-53 [North St] (North) for 1.7 km
10:43 AM	117.4 km	Keep STRAIGHT onto VT-53 [Lake Dunmore Rd] for 0.9 km
10:44 AM	118.4 km	Bear LEFT (West) onto Fern Lake Rd [East Rd] for 0.5 km
10:45 AM	118.8 km	Keep STRAIGHT onto Fern Lake Rd for 3.3 km
10:48 AM	122.1 km	Turn RIGHT (North) onto US-7 [Route 7] for 11.9 km
10:57 AM	134.1 km	Turn RIGHT (East) onto VT-116 [Ossie Rd] for 0.8 km
10:59 AM	134.9 km	Bear LEFT (North-East) onto VT-116 [Church St] for 0.1 km
10:59 AM	135.0 km	Keep STRAIGHT onto VT-116 [Case St] for 0.9 km
11:00 AM	135.9 km	At VT-116, stay on VT-116 [Case St] (North) for 8.7 km
11:06 AM	144.7 km	Keep STRAIGHT onto VT-116 [S 116 Rd] for 8.8 km
11:13 AM	153.5 km	Turn RIGHT (East) onto VT-116 [VT-17] for 0.1 km
11:13 AM	153.7 km	Keep STRAIGHT to stay on VT-116 [VT-17] for 20 m

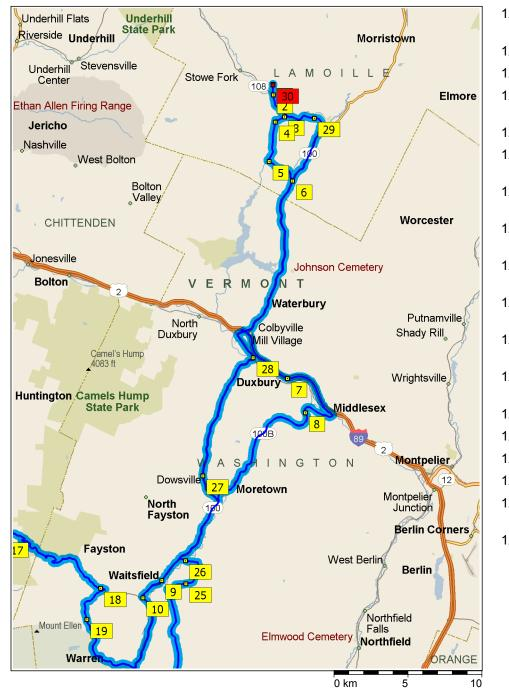
Copyright © and (P) 1988–2012 Microsoft Corporation and/or its suppliers. All rights reserved. http://www.microsoft.com/streets/ Certain mapping and direction data © 2012 NAVTEQ. All rights reserved. The Data for areas of Canada includes information taken with permission from Canadian authorities, including: © Her Majesty the Queen in Right of Canada, © Queen's Printer for Ontario. NAVTEQ on NAVTEQ on NAVTEQ. ON BOARD are trademarks of NAVTEQ. © 2012 Tele Atlas North America, Inc. All rights reserved. Tele Atlas and Tele Atlas North America are trademarks of Tele Atlas, Inc. © 2012 by Applied Geographic Solutions. All rights reserved. Portions © Copyright 2012 by Woodall Publications Corp. All rights reserved.



11:13 AM	153.7 km	15 At VT-116, stay on VT-116 [VT-17] (East) for 3.5 km
11:18 AM	157.1 km	16 At VT-17, stay on VT-116 [VT-17] (East) for 3.5 km
11:21 AM	160.6 km	Bear RIGHT (North) onto VT-17 [Drake Woods Rd] for 3.1 km
11:24 AM	163.7 km	Keep STRAIGHT onto VT-17 [VT Route 17] for 9.0 km
11:31 AM	172.7 km	17 At VT-17, stay on VT-17 [McCullough Tpke] (North-East) for 4.0 km
11:35 AM	176.6 km	Keep STRAIGHT onto VT-17 [Mill Brook Rd] for 6.2 km
11:42 AM	182.8 km	18 At near Fayston, stay on VT-17 [Mill Brook Rd] (East) for 0.3 km
11:42 AM	183.1 km	Turn RIGHT (South-West) onto German Flats Rd for 2.9 km
11:46 AM	186.0 km	19 At near Fayston, stay on German Flats Rd (South) for 2.8 km
11:49 AM	188.8 km	Turn LEFT (East) onto Sugarbush Access Rd for 3.0 km
11:53 AM	191.8 km	20 At Sugarbush Access Rd, stay on Sugarbush Access Rd (East) for 0.1 km
11:53 AM	191.8 km	Turn RIGHT (South) onto VT-100 [43rd Infantry Division Memorial Hwy] for 3.4 km
11:56 AM	195.2 km	21 At Covered Bridge Rd, turn LEFT (East) onto Covered Bridge Rd for 0.3 km
11:57 AM	195.6 km	22 At Main St, turn LEFT (North) onto Main St for 0.3 km
11:57 AM	195.9 km	Bear RIGHT (North-East) onto Flat Iron Rd for 0.1 km
11:58 AM	196.0 km	23 At Flat Iron Rd, stay on Flat Iron Rd (East) for 80 m
11:58 AM	196.0 km	Turn RIGHT (East) onto Brook Rd for 3.2 km
12:02 PM	199.3 km	24 At Brook Rd, stay on Brook Rd (North) for 0.4 km
12:03 PM	199.7 km	Road name changes to E Warren Rd for 9.0 km
12:13 PM	208.7 km	Turn RIGHT (East) onto Joslin Hill Rd for 1.4 km

Copyright © and (P) 1988–2012 Microsoft Corporation and/or its suppliers. All rights reserved. http://www.microsoft.com/streets/

Certain mapping and direction data © 2012 NAVTEQ. All rights reserved. The Data for areas of Canada includes information taken with permission from Canadian authorities, including: © Her Majesty the Queen in Right of Canada, © Queen's Printer for Page 4 of that is NAVTEQ and NAVTEQ on ON BOARD are trademarks of NAVTEQ. © 2012 Tele Atlas so that are trademarks of Tele Atlas and Tele Atlas and Tele Atlas and Tele Atlas North America are trademarks of Tele Atlas, Inc. © 2012 by Applied Geographic Solutions. All rights reserved. Tele Atlas and Tele Atlas North America are trademarks of Tele Atlas, Inc. © 2012 tele Atlas North America, Inc. All rights reserved. Tele Atlas North America are trademarks of Tele Atlas, Inc. © 2012 by Applied Geographic Solutions. All rights reserved.



12:15 PM	210.1 km	25 At near Waitsfield Common, stay on Joslin Hill Rd (East) for 0.5 km
12:16 PM	210.6 km	Road name changes to East Rd for 10 m
12:16 PM	210.6 km	Turn LEFT (West) onto North Rd for 1.5 km
12:19 PM	212.1 km	Turn LEFT (West) onto Tremblay Rd [Trembly Rd] for 0.6 km
12:20 PM	212.7 km	Keep STRAIGHT onto Tremblay Rd for 10 m
12:20 PM	212.7 km	Keep STRAIGHT onto Tremblay Rd [Trembly Rd] for 0.3 km
12:20 PM	212.9 km	Turn LEFT (South) onto Village Wds [Village Woods] for 10 m
12:21 PM	212.9 km	26 At near Waitsfield Common, return North on Village Wds [Village Woods] for 10 m
12:21 PM	213.0 km	Turn LEFT (West) onto Tremblay Rd [Trembly Rd] for 0.4 km
12:22 PM	213.4 km	Turn RIGHT (North-East) onto VT-100 [Main St] for 5.0 km
12:26 PM	218.4 km	Turn LEFT (West) onto VT-100 [VT Route 100] for 2.1 km
12:28 PM	220.5 km	27 At VT-100, stay on VT-100 [VT Route 100] (North) for 9.2 km
12:35 PM	229.7 km	Turn LEFT (North) onto US-2 [VT-100] for 0.1 km
12:35 PM	229.8 km	28 At US-2, stay on US-2 [VT-100] (North) for 1.9 km
12:38 PM	231.8 km	Keep RIGHT onto Local road(s) for 50 m
12:38 PM	231.8 km	Bear RIGHT (East) onto VT-100 for 16.2 km
12:52 PM	248.0 km	Turn LEFT (North) onto VT-108 [Mountain Rd] for 1.3 km
12:54 PM	249.2 km	29 At Mountain Rd, stay on VT-108 [Mountain Rd] (West) for 4.0 km
1:00 PM	253.2 km	Bear RIGHT (North) onto Edson Hill Rd for 0.6 km
1:01 PM	253.8 km	30 Arrive Stowehof Inn

Copyright © and (P) 1988–2012 Microsoft Corporation and/or its suppliers. All rights reserved. http://www.microsoft.com/streets/ Certain mapping and direction data © 2012 NAVTEQ. All rights reserved. The Data for areas of Canada includes information taken with permission from Canadian authorities, including: © Her Majesty the Queen in Right of Canada, © Queen's Printer for Ontario. NAVTEQ on NAVTEQ on NAVTEQ on DN BOARD are trademarks of NAVTEQ. © 2012 Tele Atlas North America, Inc. All rights reserved. Tele Atlas and Tele Atlas and Tele Atlas North America are trademarks of Tele Atlas, Inc. © 2012 by Applied Geographic Solutions. All rights reserved. Portions © Copyright 2012 by Woodall Publications Corp. All rights reserved.